2509/8/2000

ISSN 0126-5539

	PERSATUAN GEOLOGI MALAY	SIA
	ARTA GEOLOG	Ŋ
Provide States	NEWSLETTER OF THE GEOLOGICAL SOCIETY OF MAL	AYSIA
Cielce	KANDUNGAN (Contents)	
J. VE	CATATAN GEOLOGI (Geological Notes)	
1967 Ar 1967 Ar	Robert B. Tate: A new Earth theory for the new Millennium	73
GEOLOGICAL SOCIETY OF	PERTEMUAN PERSATUAN (Meetings of the Society)	
MALAYSIA	Dynamic Stratigraphy & Tectonics of Peninsular Malaysia: Third Seminar — The Mesozoic of Peninsular Malaysia — Report	77
	Programme Abstracts of Papers	78 80
	Peter Hobbs: Measurement of shrinkage limit	85
	Malam Geologis Muda III/Young Geologist Nite III Abd. Rasid Jaapar: Soil and rock description for civil engineering purposes: overview on current practice in Malaysia and the need for geological institutions involvement Tajul Anuar Jamaluddin and Mogana Sundaram: Excavatability assessment of weathered rock mass — case studies from Ijok, Selangor and Kemaman, Terengganu	86 88 93
. dina . 12	Laporan Seminar Setengah Hari "Penggunaan Geofizik dalam Kajian Geoteknik"	95
	Peter Boles: DLIS and archival of interpreted petrophysical data	97
	BERITA-BERITA PERSATUAN (News of the Society)	
Jilid 26	Keahlian (Membership)	99
No. 3	Pertukaran Alamat (Change of Address)	99
THE WORLD R.	Current Addresses Wanted	100
/olume 26	Pertambahan Baru Perpustakaan (New Library Additions)	100
No. 3	BERITA-BERITA LAIN (Other News)	
May-Jun	Kalendar (Calendar)	105
2000	DIKELUARKAN DWIBULANAN ISSUED BIMONTHLY	

PERSATUAN GEOLOGI MALAYSIA Geological Society of Malaysia

Majlis (Council) 2000/2001

Presiden (President):Naib Presiden (Vice-President):Setiausaha (Secretary):Penolong Setiausaha (Asst. Secretary):Bendahari (Treasurer):Pengarang (Editor):Presiden Yang Dahulu (Immediate Past President):

Ahli-Ahli Majlis (Councillors)

2000-2002

Abdul Rahim Samsudin Azmi Yakzan M. Selvarajah Tajul Anuar Jamaluddin

2000-2001

Hamdan Hassan Liew Kit Kong Mogana Sundaram Tan Boon Kong

Jawatankuasa Kecil Pengarang (Editorial Subcommittee)

Teh Guan Hoe (Pengerusi/Chairman)

Fan Ah Kwai

Ng Tham Fatt

J.J. Pereira

Abdul Ghani Rafek

Lee Chai Peng

Teh Guan Hoe

Ibrahim Komoo

Mohd. Shafeea Leman

Nik Ramli Nik Hassan

Ahmad Tajuddin Ibrahim

Lembaga Penasihat Pengarang (Editorial Advisory Board)

Aw Peck Chin Azhar Hj. Hussin K.R. Chakraborty Choo Mun Keong Chu Leng Heng Denis N.K. Tan

法国际保险中

Foo Wah Yang C.A. Foss N.S. Haile C.S. Hutchison Lee Chai Peng Leong Lap Sau Mazlan Madon Ian Metcalfe S. Paramananthan Senathi Rajah Shu Yeoh Khoon P.H. Stauffer Tan Boon Kong Tan Teong Hing Teoh Lay Hock H.D. Tjia Wan Hasiah Abd. Yeap Cheng Hock

About the Society

The Society was founded in 1967 with the aim of promoting the advancement of earth sciences particularly in Malaysia and the Southeast Asian region.

The Society has a membership of about 600 earth scientists interested in Malaysia and other Southeast Asian regions. The membership is worldwide in distribution.

Published by the Geological Society of Malaysia, Department of Geology, University of Malaya, 50603 Kuala Lumpur. Tel: 603-7957 7036 Fax: 603-7956 3900 E-mail: geologi@po.jaring.my

Printed by Art Printing Works Sdn. Bhd., 29 Jalan Riong, 59100 Kuala Lumpur.

CATATAN GEOLOGI Geological Notes

A new Earth theory for the new Millennium

ROBERT B. TATE c/o The Orchard, Hatton Lane Hatton, Warrington WA4 4DA Cheshire, U.K.

Are you dissatisfied with Plate Tectonics because the theory does not explain every problem? Do not despair! As a change from looking down a microscope or hammering exposures, take a look at a new theory which has been devised by Professor Karsten M. Storetvedt, a geophysicist at the University of Bergen, Norway.

Working in conjunction with the late Professor S.K. Runcorn, Professor Storetvedt has, during the past 25 years, developed an alternative theory to Plate Tectonics. Noting that the rocks in Antarctica were deposited in warm water over a long period of time, Professor Storetvedt questions the validity of polar-derived tilloids in South America, South Africa, India and Australia. The glacial rocks are thought to have been deposited in a cold spell rather than prolonged polar glaciation. The Ordovician South pole was located in central Africa (for example, tilloids are reported from the late Precambrian in Nigeria and Angola) and gradually migrated — in a series of jerks towards its present position in Antarctica. Thus in the geological past, the Earth's orientation in space was at 90 degrees to its present position. Paleo-equators from 450 million years ago through to present have moved in short-lived spasms with intervening long periods of stability. These tectonic spasms cause widespread volcanism with eruption of plateau basalts. There have been seven distinct spasms since the Precambrian, the paleo-South pole eventually reaching Antarctica about 35 million years BP at the start of processes which lead to the Quaternary Ice Age. The spasms occur when the Earth's axis is out of alignment with the astronomical (celestial) axis (see Fig. 1); when both axes coincide, the Earth is stable.

Polar magnetic curves imply relative motion of the continents and only small rotational adjustment is required to explain the known polar-wandering curves. Reorientation of continents does not occur until Alpine time. Submarine trenches occur mostly around the Pacific rim and there are no subduction sinks around Antarctica. Although several tectonic plates appear to be moving towards Antarctica, Antarctica is not under compression. Africa and Antarctica are stationary but they should be moving apart according to the spreading centres between them! The trenches are largely empty of sediments and those which are found are often flat lying and undeformed. The heat flow at ocean ridges is considered not to be excessive.

In the early Paleozoic, the continents were formally covered by the sea; much of N America was under water in the Ordovician and between then and the late Permian, the sea receded to cover only 20% before returning during the Upper Mesozoic. Today there is more dry continent exposed than at any time since the Cambrian. Water is coming to the surface of the Earth continuously during the volcanic process and the total amount of water in the Earth's system has increased, yet the continents have become drier.

ISSN 0126-5539

Warta Geologi, Vol. 26, No. 3, May-Jun 2000, pp. 73-75

ROBERT B. TATE

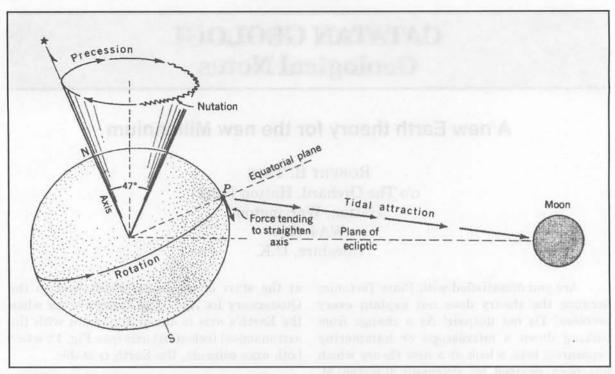


Figure 1. Spasms occur when the Earth's axis is out of alignment with the astronomical (celestial) axis.

As planet Earth cooled, a massive reorganisation of the Earth's interior has resulted in oceanisation being greater in the southern hemisphere; the oceanic basins are secondary features and the density of the core is lower than expected. The mantle under the continents is lighter than under the oceans and this is confirmed by seismic thermography. Mantle upwelling creates oceanic crust which is stable whereas the continents become unstable although continents were initially stable when the Earth was first formed.

The oceanic crust rises and falls periodically; whenever there is a rise, there is increased volcanism and when a fall increased sedimentation. Continental crust varies a great deal in thickness and basins develop where the crust is thinner. Chemical erosion explains thinning of the crust largely along the continent/ ocean margins. The erosion process begins at the Earth's core and causes a phenomenon termed oceanisation, a theory developed by Beloussov in the Fifties. Fluids from the core have destroyed the early Pan-continental sialic crust which has broken down. As the crust becomes thinner, updoming and collapse occur in the surface layers with injection and eruption of basalt. These phenomena are apparent in the Basin and Range Province in N America, in Tibet where there is no mantle but updoming is beginning. In the Peruvian-Bolivian Altiplano — the largest inland region of drainage in South America which includes Lake Titicaca — there is collapse but as yet no basalt and in the Mediterranean where updoming took place in the Lower Cenozoic followed by a two-stage collapse, with the formation of salt basins in the Upper Cenozoic and final collapse in the Quaternary.

Many continental fragments remain in the oceanic crust provide evidence in support the oceanisation theory. Iceland sits astride the mid-Atlantic ridge MORB basalts yet the basalts contain granite pebbles and in other ridges, blocks of quartzite and thermometamorphic rocks have been found within oceanic basalts. The Pre-Cambrian greenstone belts in Africa represent the beginnings of oceanisation; the oceanisation process does not start fully until the Cretaceous. Prior to the Lower Cenozoic there were no deep ocean basins.

74

Some of the more contentious conclusions involve tectonics and include mountain building which is thought to be a recent phenomenon and is the last most important phase in Earth evolution. The Mesozoic was flatter with almost no topography and high mountains did not appear until the late Miocene. There are two great circles of tectonic activity at right angles, the Circum Pacific and the Alpine belt. In the Alpine belt, the tectonic zones young from N to S which is explained by changes in speed of rotation and the Coriolis effect (see diagram). During Alpine time, there was compression towards the equator and rotation of continents. In the Hercynian, magmatic extension was caused by deceleration; acceleration causes compression and injection/uplift of ophiolites into pods along tectonic weakness lines. Another tectonic belt lies at right angles and includes, for example, the Urals and the Rhine graben.

Magnetic reversal is caused by unstable periods created by changes in the core liquid affected by the Coriolis force and disparity in the Earth/celestial axis alignments. Magnetic anomalies in the oceans are not related to polar wandering but are formed by changes in susceptibility and induction. The planet Venus today is similar to the Earth in Archean time; however, carbon dioxide originating from the Earth's core has combined with calcium to form limestones which has enabled the Earth to cool. Venus, closer to the Sun, remains hot.

A detailed exposition of the above theory is given in Professor Storetvedt's 1997 book entitled "History of the Earth — a chain of related phenomena. The Earth is a System" published by and available from the University of Bergen Press, P.O. Box 4213, Nygardstangen, N5028 Bergen, Norway. Price US\$70. As in Plate Tectonics, it helps to have an inflatable Earth globe to understand Professor Storetvedt's theory.

The above account is written from hastily compiled notes at a stimulating lecture given by Professor Storetvedt to the Geological Society of Malaysia meeting held in the University of Malaya on 30th November, 1998. The author offers his apologies for any errors which may have been inadvertently included.

Note received 19 September 1999

Geological Evolution of South-East Asia

CHARLES S. HUTCHISON

The shore account to so the others have been computed as the stimulating lecture given by Professor Starph out to the Ordenned Scherk of Delivers, mousing to be in the Ordenned Scherk Malars on 2018 November, 1979. The melan offers his molecules for any errors which mushave been another brock on the del

NEW

mont on developming servicentics realized anterior and monomorphic of ophician service independencies fines. Another some bott the at right angles and main for example, the Utale and the Frage protoco

an other and the second second



GEOLOGICAL SOCIETY OF MALAYSIA

SPECIAL LOW-PRICED SOFT-COVER EDITION LIMITED STOCK! GET YOUR COPY NOW!

PRICE:

Member	
Non-Memb	er
Student Me	ember

: RM50.00 : RM100.00 : RM30.00

Cheques, Money Orders, Postal Orders or Bank Drafts must accompany local orders. Please add 80 sen for postage. For foreign orders, please send your purchase order. We will invoice you in your own currency. Orders should be addressed to: The Hon. Assistant Secretary GEOLOGICAL SOCIETY OF MALAYSIA c/o Dept. of Geology, University of Malaya 50603 Kuala Lumpur, MALAYSIA

PERRIBMIUAN PERSATUAN Meetings of the Society

Ceramah Teknik (Technical Talk)

Dynamic Stratigraphy & Tectonics of Peninsular Malaysia Third Seminar — The Mesozoic of Peninsular Malaysia

> Saturday, 13 May 2000 Dept. of Geology, University of Malaya **REPORT**

This 3rd in the series of Seminars on the Dynamic Stratigraphy & Tectonics of Peninsular Malaysia entitled "*The Mesozoic of Peninsular Malaysia*" was held on Saturday 13th May 2000 at the Geology Department, University of Malaya.

The Mesozoic Era is believed to be the time period when the main geological events that resulted in the present configuration of the Malay Peninsula occurred. The Mesozoic is also the centre-stage for the 'major clash' between the different hypotheses concerning the tectonic evolution of the peninsula. The collision between the subduction-tectonics school and the rift-graben tectonics school has managed to excite the geological community in the late 1970's and the early 1980's, locally and abroad. Much of the Mesozoic geology, however, remain unknown or uncertain to date. Good quality geological data, based on the mapping of complete sequences, is still very limited.

In this third seminar, seven research papers on the Mesozoic geology of Peninsular Malaysia were presented. Three of the papers were reviews and syntheses of current understanding of the Mesozoic geology while the other four papers were reports of new findings and interpretations.

The committee wishes to thank all speakers and co-authors for taking time to write and present their papers. My personal thanks to all committee members and helpers for organising and running the seminar and preparing the seminar handout. Thanks are also due to the Head of Geology Department, University of Malaya, Assoc. Prof. Dr. Azhar Hj. Hussin for the use of the venue.

> Abdul Hadi Abd. Rahman Chairman GSM Sedimentology & Stratigraphy Wroking Group

Warta Geologi, Vol. 26, No. 3, May-Jun 2000

Dynamic Stratigraphy & Tectonics of Peninsular Malaysia Third Seminar — The Mesozoic of Peninsular Malaysia

Saturday, 13 May 2000 Dept. of Geology, University of Malaya

Programme

8.45 – 9.30 am	:	Registration		
9.30 - 9.40 am	:	A short welcoming speech		
9.40 - 9.50 am	:	An opening speech by the Head, Geology Department, UM		
9.50 – 10.10 am :		Paper 1: Tectonics of deformed and undeformed Jurassic-Cretaceous strata of Peninsular Malaysia H.D. Tjia (<i>Petronas PRSS</i>)		
10.10 - 10.20 am	:	Discussion		
10.20 – 10.40 am	:	Paper 2: Syndepositional deformations in the Permo-Triassic and Latest Triassic to Cretaceous Central Basins of Peninsular Malaysia Mustaffa Kamal Shuib (University of Malaya)		
10.40 – 10.50 am	:	Discussion		
10.50 – 11.00 am	:	Tea Break		
11.00 – 11.20 am	:	Paper 3: Mesozoic mafic dykes from Eastern Belt — Part I: Textural study of the older dykes Azman Abdul Ghani (University of Malaya)		
11.20 - 11.30 am	:	Discussion		
11.30 – 11.50 am :		Paper 4: The Mesozoic of the Central Belt of the Malay Peninsular — Part I: Stratigraphy and depositional sequence Abdul Hadi A.R. & Mustaffa Kamal Shuib (University of Malaya)		
11.50 - 12.00 noon	:	Discussion		
12.00–12.20 pm	:	Paper 5: The Mesozoic of the Central Belt of the Malay Peninsular — Part II: Basin configuration and tectonism Mustaffa Kamal Shuib & Abdul Hadi A.R. (University of Malaya)		
12.20 – 12.30 pm	:	Discussion		
12.30 – 12.50 pm	:	Paper 6: Mesozoic mafic dykes from Eastern Belt — Part II: Geochemistry of the younger dykes Azman A. Ghani (University of Malaya)		
12.50 – 1.00 pm	:	Discussion		
1.00 – 1.20 pm	- 1.20 pm : Paper 7: The Mesozoic tectonics of Peninsular Malaysia — overview Mustaffa Kamal Shuib (University of Malaya)			
1.20 – 1.30 pm	:	Discussion		
1.30 - 1.40 pm	:	Closing Remarks		
1.40 pm		Lunch		

Warta Geologi, Vol. 26, No. 3, May-Jun 2000



Dynamic Stratigraphy & Tectonics of Peninsular Malaysia Third Seminar — The Mesozoic of Peninsular Malaysia

Saturday, 13 May 2000 Dept. of Geology, University of Malaya Abstracts of Papers

Tectonics of deformed and undeformed Jurassic-Cretaceous strata of Peninsular Malaysia

H.D. Тла

Petronas Research & Scientific Services Sdn. Bhd. Lots 3288 & 3289 Kawasan Institusi Bangi 43000 Kajang, Selangor

The Jurassic-Cretaceous (JK) strata in Peninsular Malaysia occur as folded sequences (Tembeling Group, Koh Formation, Bertangga Sandstone) but also as undeformed, slightly tilted strata (Gagau Group, Ulu Endau Formation, Panti Sandstone). In recent years, some workers have claimed that the middle-upper Triassic strata (Semantan Formation, Gemas Formation) exhibit structural styles similar to the folded JK strata. This led them to suggest that the upper Triassic-lower Jurassic Titiwangsa granitoid complex resulted from anorogenic emplacement, and that the latest major deformation in the peninsula was of Cretaceous-Tertiary age. This hypothesis does not explain: (1) the regional extent of late Triassic to early Jurassic granitoids throughout continental Southeast Asia and Sundaland; (2) the occurrence of deformed strata adjacent to some of the granitoid bodies; (3) sharply bonded, thin thermal aureoles consisting of cross-cutting contacts with country rock; (4) the absence of regional cleavage in the JK strata in contrast with its presence in the older Triassic rocks. A study of good quality, remotely-sensed images covering Peninsular Malaysia has resulted in the following conclusions: (a) the JK Koh, Tembeling and Bertangga Sandstone sequences were laid down in pull-apart depressions; (b) these depressions were developed through dextral slip motions on its major, bounding faults that trend north-south; (c) after the depressions were filled, dextral strike-slip motions continued in a transpressive regime which caused the sediment fill to be deformed into NNW-striking drag folds (These strike-slip movements persisted until middle Eocene as reset ages of cataclastics from major fault zones of the peninsula seemed to indicate); (d) the JK-strata (Gagau, Panti Sandstone) outside the influence of renewed fault movements remained essentially undisturbed; (e) the structural style of the JK-strata is favourable for the entrapment of hydrocarbons, if source material is present. This study further re-establishes the widely accepted concept that during late Triassic-early Jurassic time, Southeast Asia experienced strong tectonic deformation that was accompanied by the emplacement of the Titiwangsa and coeval granitoid complexes.

Syndepositional deformations in the Permo-Triassic and Latest Triassic to Cretaceous Central Basins of Peninsular Malaysia

MUSTAFFA KAMAL SHUIB

Department of Geology University of Malaya 50603 Kuala Lumpur

This contribution is aimed at presenting the various syndepositional structures that are found within the central Basins and its margins, to determine the nature of the Mesozoic Central Basin of Peninsular Malaysia. Numerous direct evidences for syn-sedimentary tectonism are found within the strata of the Central Basins. These include slumps, syn-sedimentary normal and strike-slip faults, syn-sedimentary folds, and shale injection structures. The evidence that comes from these syndepositional structures is that sedimentation is continuous with transcurrent tectonism. Although shallow syndepositional structures may or may not reflects the deep seated tectonisms, many features associated with these structures points to the interpretation that the Permo-Triassic Central basin has a graven geometry that is controlled by deep seated dextral; shear zones at depth. These include its association with dextral transcurrent basin margin faults (Bentong-Raub Zone), rapid facies changes within the basin and intermediate to acid volcanics and volcaniclastics. In addition, the presence of acid volcanic would suggest that the basin must be underlained by thinned continental crust and reflects the deep seated movements that have occurred. Similarly, the syndepositional structures in the Jurassic-Cretaceous strata support the interpretation that these deposits were deposited in small fault controlled basins. Their occurrences along the Lebir fault zone are taken to indicate that these basins were developed in a transtensional setting.

Mesozoic mafic dykes from the Eastern Belt — Part I: Textural studies of the older dykes

Azman Abdul Ghani

Department of Geology University of Malaya 50603 Kuala Lumpur

Mesozoic mafic dykes in the Eastern Belt of Peninsular Malaysia can be divided into two based on their field occurrence. They are the older dykes which are synplutonic to their felsic host and younger dykes which post date their felsic host. Synplutonic features shown by the older dykes are recrystallisation of the dyke with the production of amphibolite or hornfelsic texture, necking of the dyke along its length, back-veining into the dyke and dismemberment of the dyke into trains of amoeboid enclaves. Inclusions of the host material in the dykes suggest that the quenched dykes' carapace were sometimes breached by host vein material which broke up into globules on penetrating the more fluid interior of the dykes. All these features suggest that the hot mafic dyke magma intruded into mobile semi solid felsic magma.

The Mesozoic of the Central Belt of Malay Peninsula - Part I:

ABDUL HADI ABD. RAHMAN & MUSTAFFA KAMAL SHUIB

Stratigraphy and depositional sequence

Department of Geology University of Malaya 50603 Kuala Lumpur

The Central Belt of the Malay Peninsula is a loosely defined geologic terrain which display distinct geographical and geological characteristics. The geology of the Central Belt may be defined by the northsouth trending fault zones of Bentong-Raub and Lebir, the Late Palaeozoic to Mesozoic stratigraphic succession, the bounding unconformities, the north-south trending granite ranges, Mesozoic volcanism and also probably the presence of serpentinites.

The Mesozoic stratigraphy of the Malay Peninsula have been grouped into two megasequences which are bounded by regional unconformities. These megasequences are the largely Triassic Semanggol-Semantan megasequence and the Jurassic-Cretaceous Tembeling Megasequence. Based on the structural, magmatic, geochronological, palaeontological and stratigraphic data available, four time-slice sections and paleogeographic maps for the Mesozoic stratigraphic succession can be reconstructed. These are:

- (i) Permian to Early Triassic section;
- (ii) Middle Triassic section;
- (iii) Late Triassic section:
- (iv) End of Triassic to Cretaceous section.

The Middle to Upper Permian paleogeography consist of a warm shallow marine environment with widespread volcanic activities and volcanic islands which display close resemblance to some areas in Japan today. The Early Triassic rock distribution to indicate that along the margin of the Central Belt, sedimentation was strongly influenced by steep slopes that could have developed during basin extension.

The Middle Triassic paleogeography is characterised by the 'flysch' Semantan Formation, which indicate the domination of deep water environment with pronounced volcanism.

The Late Triassic times witness a gradual change from a deep marine environment to shallow water conditions, which is reflected in the increase in the proportion of conglomerates, limestones lenses and tuff beds.

The Indosinian Orogeny of Southeast Asia marks the end of Late Triassic marine, flysch-type sedimentation and the beginning of the predominantly continental Jurassic-Cretaceous sedimentation. However, the evidences available indicate that this orogeny is not of mountain building proportion. The Jurassic-Cretaceous paleogeography begins with a shallow marine environment, which swiftly gave way to the continental regime of the Tembeling times.

The Mesozoic of the Central Belt of Malay Peninsula — Part II: Basin configuration and tectonism

MUSTAFFA KAMAL SHUIB & ABDUL HADI ABD. RAHMAN

Department of Geology University of Malaya 50603 Kuala Lumpur

The Central Basins infillings are divided into 2 megasequences. They are the Permo-Triassic Semanggol-Semantan Megasequence and the overlying Latest Triassic to Cretaceous Tembeling Megasequence. These infillings can further be divided into 3 depositional sequences. The first two is predominantly marine and the third predominantly continental. They represent a complete transgressive-regressive cycle that marks the opening and closing of the Permo-Triassic basin and the initiation of the Latest Triassic to Cretaceous intermontane basins.

The first depositional sequence (Permian-Early Triassic) consists of continental sediments at its base that grades into shallow marine and then to deeper marine at the top. The sequence marks the opening of the basin. The second sequence (Middle Triassic to Late Triassic) begins with deep marine turbidites and volcaniclastics that grades into shallow marine sediments to the top. It marks the rifting of the basin and then followed by the initiation of the gradual closure of the basin.

From the sedimentological and structural characteristics, the Permo-Triassic basin can be considered to have a graben-like configuration. The graben have a roughly N-S trend. The nature of the margin fault zones with steeply dipping faults that have downthrown side into the basin and exhibiting dextral transpressive and transtensive character suggest that the basin is a strike-slip control basin.

The third sequence (Latest Triassic to Cretaceous) marks the closure of the basin and the initiation of new successor basins. The basins although small, are characterized by a wide variety of depositional facies, from fluviatile to deltaic to lacustrine facies. Facies changes can be abrupt. Locally, acid extrusive rocks are found. These suggest a syn-sedimentary tectonic control on the deposition.

The overall synclinal nature and asymmetric character of the basin together with their occurrences along the Lebir Fault Zone may be taken to indicate that these small Latest Triassic to Cretaceous basins are also strike-slip fault control inter-montane basins.

Mesozoic mafic dykes from the Eastern Belt — Part II: Geochemistry of the younger dykes

Azman Abdul Ghani

Department of Geology University of Malaya 50603 Kuala Lumpur

Mafic to intermediate Carboniferous dykes are common throughout the Eastern Belt of Peninsular Malaysia. They are mainly dolerite, containing mainly plagioclase, clinopyroxene, quartz and opaque phases. They plot in the basalt-trachybasalt-basaltic and andesite-basaltic trachyandesite fields in a total alkali silica diagram (TAS diagram). The SiO₂ content of the dykes are between 46.4 to 58.68% (mean 50.97%) and are both quartz and olivine normative. They evolved from saturated (Ol-Di-Hy) to over saturated (Di-Hy-Q) basaltic magmas ranging in composition from olivine tholeiite to quartz tholeiite. The geochemical data indicate that the dykes magma is tholeiite, and similar to the magma formed in a continental within plate tectonic setting.

Warta Geologi, Vol. 26, No. 3, May-Jun 2000

The Mesozoic tectonics of Peninsular Malaysia — an overview

Mustaffa Kamal Shuib

Department of Geology University of Malaya 50603 Kuala Lumpur

In contrast to the established and popularly accepted tectonic models of steady state subduction and allochthonous terrane accretion, the overall features of the Palaeozoic and Mesozoic of Peninsular Malaysia are consistent with the extensional opening of a narrow seaway, with or without an oceanic crust, and the ensuing dextral transcurrent amalgamation of the 2 detached blocks.


The Bentong-Raub Zone which is supposed to be an oceanic suture zone; base on the presence of the small bodies of serpentinites, contain no records of oceanic crust. It is highly likely the zone represent just a narrow ocean or seaway. The distinct faunal difference between the 2 provinces suggests that although a narrow sea separated them, they were also located at different palaeolatitudes; the western province to the south and the eastern province further to the north. But by Late Permian time they could have amalgamated by dextral transcurrent movements into a single block. In addition the structures found within the Bentong-Raub Zone exhibit none of the typical characteristics of collision suture zone but typical of transcurrent tectonics.

The bulk of the Permo-Triassic Central basin sediments are shallow to deep-water clastics and volcaniclastics exhibiting rapid facies changes deposited in a rapidly subsiding basin. It has a graben configuration. The acid nature of the tuffs suggests that the sediments were not deposited on oceanic crust. It developed at the late stage of the dextral transcurrent amalgamation by pull-apart mechanisms.

Mantle upwelling would have thinned the crust beneath the Central Basin. This would supply enough heat to metamorphose part of the central basin infillings into what is now the Taku schist. It also would provide enough heat to cause adiabatic decompression so that the Late Permian (255 Ma) granites could intrude into plane of weakness in the uplifted Eastern Belt.

Continued dextral transcurrent movements would eventually lead to the inversion of the Central Basin resulting in widespread uplift along with the intrusions of Late Triassic granites along major strike-slip faults zones.

Further transcurrent movements would eventually uplift and faulted into half grabens which were eventually filled with predominantly Upper Jurassic to Cretaceous continental sediments, that were eventually deformed by sinistral transcurrent movements along the Lebir fault zone.



Peter Hobbs

Warta Geologi, Vol. 26, No. 3, May-Jun 2000

Measurement of shrinkage limit

Peter Hobbs

Laporan (Report)

Dr. Peter Hobbs of the British Geological Survey presented the above technical talk on Monday 15th May 2000 at the Geology Department, University of Malaya at 5.30 pm.

Abstrak (Abstract)

Introduction

Structural damage due to subsidence, as a direct result of the swelling and shrinkage of clay soils, is estimated to cost the equivalent of 1.8 billion Malaysian Ringgit annually in Britain. Research at the British Geological Survey (BGS) has involved the gathering of shrinkage and swelling data for a variety of British sedimentary soil formation. As part of this work, a new shrinkage limit test methodology has been developed.

Shrinkage limit

Traditional methods of measuring the volumetric shrinkage of clay soils have utilised Archimedes' principle requiring immersion of the specimen in a vessel of mercury. These are two such methods, described in American Society for Testing & Materials (ASTM, D427) and British Standards (BS1377: 1990, Test 6.3). These tests permit the use of undisturbed, remoulded, or compacted specimens, and are distinct from the linear shrinkage test (BS1377: 1990, Test 6.5) which permits only remoulded samples to be tested. The mercury immersion methods have fallen into disuse in many countries due to health issues. Mercury is a significant health hazard in both liquid and vapour forms. Use of these tests with tropical residual clay soils and fissured over-consolidated clay soils is also problematic due principally to entry of mercury droplets into the specimen, and hence incorrect weight and volume measurements. Despite this, the shrinkage limit remains a fundamental soil parameter of which more use should be made.

BGS research

As part of the BGS' work a new test apparatus has been developed to measure the shrinkage limit of a 100 x 100 mm cylindrical specimen. This utilises a laser rangefinder to measure a pseudo-volume and an electronic balance to measure weight, without the need to handle the specimen. Many results have now been obtained with a prototype hand-operated apparatus, including tests on two tropical residual clay soils from Java (results to be reported in Unsat2000, Singapore). Research has also been carried out with the apparatus at Leeds University, UK by M.Sc students A.A. Kadir and D. Marchese. These data have shown interesting comparative results for de-structured and compacted specimens. A fully automatic version of the apparatus, entitled *SHRINKIT*, is under construction at BGS. It is hoped to publish papers in Geotechnique in the near future. To date, the results have highlighted structural differences between sedimentary clay soils of different plasticities and residual clay soils.

Whilst it is not anticipated that *SHRINKIT* will replace the ASTM or BS test equipment, it does have the ability to research shrinkage, and possibly swelling, in an environmentally controlled and safe manner. It is particularly suited to highly structured or weak soils where preparation and handling are difficult. Each *SHRINKIT* test requires between 2 and 4 weeks to complete, depending on the sample and the controlled drying rate. However, the large specimen is more representative of the soil structure than the small BS, or very small ASTM, specimens.

 "Malam Geologis Muda III/Young Geologist Nite III" Wednesday, 24th May 2000 Dept. of Geology, University of Malaya

High resolution seismic refrection method for geotechnical engineering purposes

WONG TING KUN

S.I. Practice — a review

MOHD. JOHARY KAAMARUDIN

Soil and rock description for civil engineering purposes: overview on current practice in Malaysia and the need for geological institutions involvement

Abd. Rasid Jaapar

Excavatability assessment of weathered rock mass — case studies from Ijok, Selangor and Kemaman, Terengganu

TAJUL ANUAR JAMALUDDIN AND MOGANA SUNDARAM

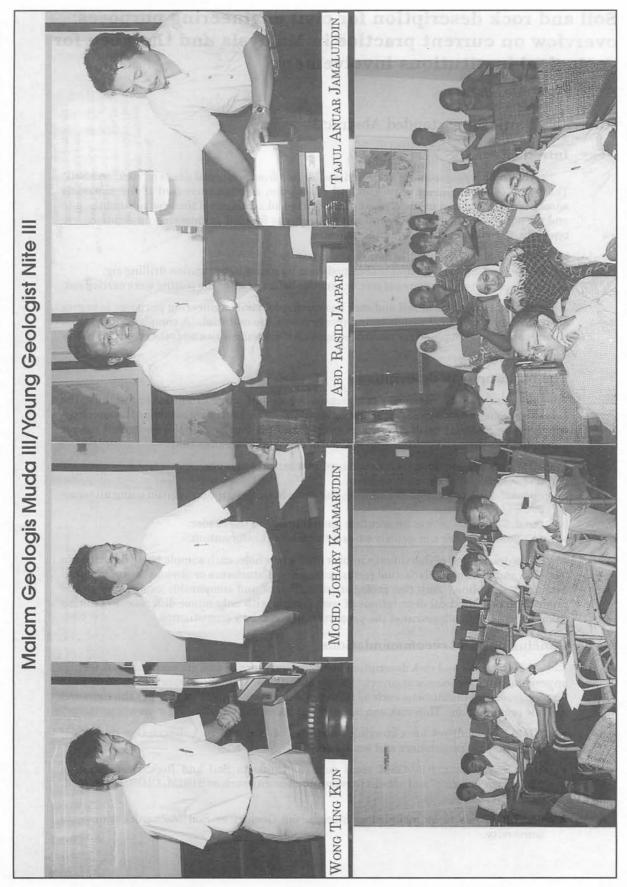
Laporan (Report)

The above "malam" saw 4 "young" speakers sharing their views and experiences in engineering geology/geophysics.

Mr. Wong presented some case studies of the seismic refraction method for site investigations. Sdr. Mohd. Johary gave a personal review of the site investigation practice vis-a-vis engineers versus geologists. Sdr. Rasid commented on the common problems of soil and rock descriptions in S.I., and the need for more input by the various professional bodies. Sdr. Dr. Tajul gave a couple of interesting case studies on the assessments of excavatability of weathered rocks.

Abstracts of presentations submitted are enclosed herein.

Tan Boon Kong Chairman Working Group on Engineering Geology & Hydrology 19th July, 2000



Warta Geologi, Vol. 26, No. 3, May-Jun 2000

88

Soil and rock description for civil engineering purposes: overview on current practice in Malaysia and the need for geological institutions involvement

Abd. Rasid Jaapar

Abstrack Panjang (Extended Abstract)

Introduction

The engineering usage of 'rock' and 'soil' differs from geological usage of 'rock' and 'soil'. The value of an engineering rock or soil description is often increased if the materials encountered are placed in the context of the geological structure of the area around the site and for big scale projects. Rock and soil descriptions for civil engineering applications are typically carried out in three main locations:

- i. in the field, at a natural or man-made exposure.
- ii. in the field, on core or sample obtained from a ground investigation drilling rig.
- iii. in the laboratory, on pieces of core or samples before or after the testing were carried out.

The main purpose of soil and rock description for civil engineering purposes is to give an indication of the likely engineering properties of the material. A complete description should comprise a simple soil or rock name, qualified discontinuities and other characteristics as appropriate.

The philosophy of description

Soil and rock description is to a certain degree subjective. In order to minimise the subjective element a systematic examination should be carried out using a standard terminology, whether the material be in natural exposure, trial pit face or samples recovered from a borehole. The use of a standardised scheme of description ensures that:

- i. all factors are considered and examined in a logical sequence.
- ii. no essential information is omitted.
- iii. no matter who describes the sample, the same basic description is given using all terms in an identical way.
- iv. the description conveys an accurate mental image to the reader.
- v. any potential user can quickly extract the relevant information.

The description of individual samples from a borehole, each sample being described in isolation and in completely factual terms, noting any disturbance or obvious loss of material caused by sampling. Any two geologists of sufficient and comparable experience should produce almost identical descriptions of each sample with only minor differences resulting from, for example, judgement of the proportion of secondary constituents.

Conclusions and recommendations

Guide for soil and rock description in Malaysian practice was not seriously look into by any engineering, geoscience or government organisations. Therefore, there is an urgency need for any geological institutions such as IGM, GSM etc. involvement as they are the right and capable organisation. This task can be carry out based on the following steps:

- IGM/GSM shall set up a steering committee on soil and rock description consists of practitioners, researchers and academicians.
- Upon completion, IGM/GSM shall publish "Guide to Soil and Rock Description in Malaysian Practice" and submit to relevant authority such as SIRIM, CIDB, BEM, IEM, MSIA etc.
- The guide has to be included in Engineering Geology or Soil Mechanics courses in university.

Your Ultimate Strategic Partner



LEO EF TEM



LEO VP SEM



Cameca TOF SIMS

Research Optical Microscopy

- High Frequency Scanning Acoustic Microscopy (SAM)
- Infrared Thermography
- Contactless Shaft Measurement System
- Confocal Laser Scanning Microscopy (CLSM)



Leica Imaging Stations





Cameca EPMA

- Scanning Electron Microscopy (SEM, VP SEM, FE SEM)
- **Energy Filtered Transmission** Electron Microscopy (EF TEM)
- X-Ray Microanalysis System (EDX, WDX)
- Focused Ion Beam System (FIB)
- Optical Defect Inspection and Review Stations (DRT)



LEO FE SEM



Jenoptik IR Camera



Cameca Magnetic Sector SIMS

- Secondary Ion Mass Spectrometry (SIMS)
- Electron Probe Microanalysis (EPMA)
- Vacuum Technology (Pumps, Leak Detectors, Components)
- Cytogenetic and Material Workstations
- Imaging Processing and Analysis (IA)



NSTRUMENTS SDN BHD (388334-U)

Head Office

E-mail

: 9A, Jalan USJ 11/3, 47620 UEP Subang Jaya, Selangor Darul Ehsan, Malaysia. Tel: 603-737 0980 Fax: 603-737 0950 Home page: http://www.htiweb.com Penang Branch : 29, Lorong Helang Dua, Desa Permai Indah, 11900 Pulau Pinang, Malaysia. Tel: 604-659 9152/153 Fax: 604-659 9154 : sales@htimail.com.my service@htimail.com.my

Schlumberger's New Fullbore Formation MicroImager Doubles Your Coverage With Core-Like Clarity

The FMI* fullbore electrical imaging tool makes evaluation of complex reservoirs simpler and quicker than ever before. Its 192 microelectrical sensors give you twice the coverage of previous tools and improved spatial resolution, to 0.2 inches.

The fullbore images enable direct structural analysis and characterization of sedimentary bodies even in extremely complex sequences. The fine detail provided by FMI images allows determination of paleocurrents and rock anisotropy, including the recognition of permeability barriers and paths. And determination of net-to-gross ratio in thin bed sand/shale sequences is automatic.


Understanding the internal structure of the rock can confirm hypotheses regarding its geological evolution and can provide valuable clues to geologists and engineers regarding local porosity and permeability changes. This is possible with the enhanced textural analysis from the new high-resolution sensors, as well as detailed evaluation of fracture networks and other secondary porosity.

Ask to see an example of the new FMI log. You'll be looking at the clearest, most complete picture of the rock available today.

Schlumberger (Malaysia) Sdn Bhd., 7th & 8th Floor, Rohas Perkasa No. 8, Jalan Perak, 50450 Kuala Lumpur. Tel: (03) 2667788. Fax: (03) 2667800.

Schlumberger

Value is the difference. *Mark of Schlumberger- the FMI tool is a MAXIS 500* tool



The Schlumberger Ultrasonic Borehole Imager Detects Openhole Problems and Fractures, Even in Oil-Base Muds.

Accurate, high-resolution, acoustic measurements by the UBI* Ultrasonic Borehole Imager let you examine an openhole for stability problems, deformation and fractures when nonconductive, oil-base muds prevent resistivity measurements. On the same trip, the UBI rotating transducer can check for corrosion and mechanical wear of the internal surface of the casing as the tool is pulled out of the hole.

No other borehole measurement gives you the thin-bed resolution you get with the UBI tool. The images, cross-section plots and pseudo-3D "spiral" plots generated from UBI measurements also reveal keyseats, breakouts, shear sliding and shale alteration to help you avoid the added drilling costs that result from stuck pipe and lost time or equipment. In addition, you get horizontal stress information for mechanical properties evaluations to predict breakouts and perforation stability in unconsolidated sands.

Talk to your Schlumberger representative about detecting openhole problems and fractures acoustically, even in oil-base muds. What UBI images show you could save you time, expense or possibly your well.

Schlumberger (Malaysia) Sdn Bhd., 7th & 8th Floor, Rohas Perkasa No. 8, Jalan Perak, 50450 Kuala Lumpur. Tel: (03) 2667788. Fax: (03) 2667800.

Schlumberger

Value is the difference. * Mark of Schlumberger- the UBI tool is a MAXIS 500* tool





Website: http://www.geoservices.com


Geoservices, the Leader in Mud Logging Services in Asia-Pacific

Advanced Logging System - NT

Pore Pressure Engineering

> Early Kick Detection

Drilling Optimisation



Real-Time Reservoir Evaluation

Wellsite Geological Services

Intranet Data Distribution & Access

Geoeast (M) Sdn Bhd.

Suite 702A, 7th Floor See Hoy Chan Plaza Jalan Raja Chulan 50200 Kuala Lumpur MALAYSIA Telephone : 603-20266641/2/3 Facsimile : 603-20266640 e-mail : Malaysia.kl@geosrv.com



People, Knowledge & Technology

Excavatability assessment of weathered rock mass — case studies from Ijok, Selangor and Kemaman, Terengganu

TAJUL ANUAR JAMALUDDIN AND MOGANA SUNDARAM

Abstrack Panjang (Extended Abstract)

The ease with which the ground can be excavated (i.e. its excavatability) must be assessed, preferably prior to the earthworks, so that civil engineering works can be realistically planned and priced. Excavatability usually becomes a disputable issue during the earthworks when the engineers or client and the contractor do not reach mutual agreement regarding the boundary between "rock" and "soil", especially when dealing with weathered rock masses. Due to insufficient geological information about the nature of the project site, the party involved may underestimate the presence of hard rock mass, thus the costs and work schedule.

Methods and costs of rock excavations vary greatly from digging, scrapping, ripping, hard ripping, blasting to loosened and blasting to fracture; depending on the geotechnical properties of the rock mass and the type, size and condition of the excavating equipment used. It is widely accepted that the most important geotechnical properties governs the excavatability of rock mass are *discontinuity* and *strength of rock materials*.

A number of systems have been developed for assessing various aspects of rock excavatability (e.g. Weaver, 1975; Kirstein, 1982; Scoble and Muftouglu, 1984). Machine manufacturer such as Caterpillar Tractor Company also suggest procedures for assessing rippability. Franklin*et al.* (1971) published a "size-strength" graph which related discontinuity spacing and rock strength to the method of excavation required. The graph was subdivided into areas of digging or scrapping, ripping, blasting to loosen, and blasting to fracture on the basis of research carried out in the United Kingdom between 1968 and 1970. The same graph was published by Fookes *et al.* (1971) who emphasized that it was at the development stage. A complete revision of the graphical method has been carried out by Pettifer and Fookes (1994), based on a total of 120 published and original case studies from all over the world. This updated 'excavatability graph" (Fig. 1), which was adopted in the present case studies, stresses the limits of ripping using different sizes of tractor.

In Case Study 1 (Ijok, Selangor), a geologist was called to give an independent professional report to clarify that the rock mass encountered at the site is really a hard rock and to recommend on the suitable method of excavation. The project site was formally a gentle hill with thick (10–20 m) residual soils and HW-CW metasedimentary rocks of the Kenny Hill Formation.

As the excavation becomes deeper into the core of the hill, the materials becomes harder and can no longer be excavated by using a conventional digging method. The rock mass contains 4 sets of discontinuity which give an average Volumetric Joint Count, $J_v = 8.73/m$, and average Discontinuity Spacing Index, $I_r = 0.46$. The material strength varies between weak to strong rock (Is₅₀ = 0.65 MPa to 4.38 MPa), with an average of medium strong rock (Is₅₀ = 2.09 MPa). Plot on the "excavatability graph" clearly indicates that the excavation of the rock mass requires D8 series tractor or higher. Blasting was recommended to loosen and to expedite the rock excavation works.

Almost a similar problem happened in Case Study II (Kemaman, Terengganu). The same method of works was applied by the geologist to assess the excavatability of the rock mass. The project site is a hill made up of massive, slightly metamorphosed, indurated rhyolite. The diggable residual soils and highly weathered rock masses have been removed, leaving behind the slightly to moderately weathered rocks in the hill. The rocks mass contains 4 sets of discontinuity (average $J_v = 2.97$ and $I_f = 1.4$) and the rock material is medium strong to very strong (average Is₅₀ = 2.6). Results clearly indicate "blasting" method is required to excavate the rock mass. Due to the existing surrounding infrastructures and human activities, controlled blasting method was recommended to minimise flyrock, noise and ground vibrations.

In conclusion, excavatability assessment is a straightforward method of work but requires a skilled geologist who is familiar with rock mass characterization in the field. By knowing the degree of excavatability of the rock mass beforehand, a comprehensive earthwork program can be planned with more accurate and realistic work schedule, logistics and costing. This can avoid unnecessary argument between the contractor and the client/engineer. The Malaysian experience however, shows that geologists are only consulted when the rock mass cannot be excavated by the equipment specified in the contract or unable to classify the earth material as soil or rock for excavatability purpose. Excavatability of a rock mass can be assessed during the SI stage. Combination of geological mapping, detailed logging of rock core samples (e.g. RQD, fracture frequency, joint characteristics) and laboratory testing (point load strength) should be sufficient for this purpose.

References

FRANKLIN, J.A., BROCH, E. AND WALTON, G., 1971. Logging the mechanical character of rock. Trans. Inst. Mining and Metallurgy, 80A, 1-9.

- FOOKES, P.G., DEARMAN, W.R. AND FRANKLIN, J.A., 1971. Some engineering aspects of rock weathering with field examples from Dartmoor and elsewhere. *Quart. Jour. Engng. Geol.*, 4, 139-185.
- KIRSTEN, H.A.D., 1982. A classification system for excavation in natural materials. The Civil Engineer in South Africa, 24, 293-308.
- PETTIFER, G.S. AND FOOKES, P.G., 1994. A revision of the graphical method for assessing the excavatability of rock. *Quart. Jour. Engng Geol.* 27, 145-164.
- SCOBLE, M.J. AND MUFTUOGLU, Y.V., 1984. Derivation of a diggability index for surface mine equipment selection. *Mining Science & Technology*, 1, 305-322.
- WEAVER, J.M., 1975. Geological factors significant in the assessment of rippability. *The Civil Engineers in South Africa*, 17, 313-316.

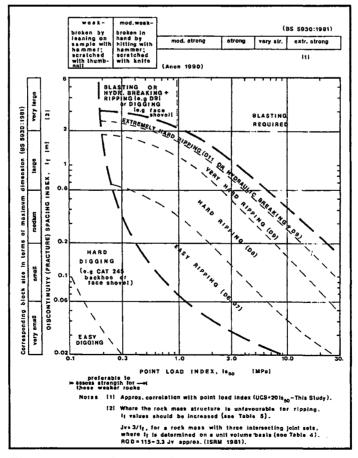


Figure 1. Revised excavatability graph (after Pettifer and Fookes, 1994).

GSM

Laporan Seminar Setengah Hari "Penggunaan Geofizik dalam Kajian Geoteknik"

Anjuran Kumpulan Geofizik Persatuan Geologi Malaysia

Satu Seminar Setengah Hari telah dianjurkan oleh Kumpulan Geofizik, Persatuan Geologi Malaysia pada 12hb Jun 2000 di Jabatan Mineral & Geosains, Ipoh, Perak.

Seminar ini telah dirasmikan oleh En. Chu Ling Heng, Timbalan Ketua Pengarah Jabatan Mineral dan Geosains Malaysia. Seramai 58 orang peserta yang terdiri daripada kalangan ahli akademik dan pelajar-pelajar institut pengajian tinggi, kontraktor, syarikat swasta, institusi penyelidikan dan jabatan kerajaan termasuklah pegawai-pengawai Jabatan Mineral dan Geosains (JMG) telah mendaftar dan hadir dalam seminar tersebut. Sebanyak lapan kertas kerja telah dibentangkan oleh ahli-ahli geofizik dan jurutera yang mencakupi aspek penggunaan teknikteknik geofizik dalam kajian kejuruteraan dan potensi kebergunaannya dalam industri pembinaan negara. Salinan kertas kerja boleh diperolehi daripada Persatuan Geologi Malaysia.


Senarai Kertas Kerja adalah seperti berikut:

- 1. En. Jamaludin Othman(JMG): Issues in engineering and environmental Geophysics
- 2. En Khairul Anuar Mohd. Nayan (UKM): Aplikasi geofizik dalam kejuruteraan geoteknik: Kajian dari kaca mata jurutera awam
- 3. Dr. Mohd Nawawi (USM): Perbandingan Pemodelan Komputer dan Kerja lapangan untuk model blok kubus menggunakan kaedah pengimejan Elektrik 2-D
- 4. En Abd. Rasid Jaapar (Soil Centralab): Application of land and underwater seismic refraction survey for Highway project: case study
- 5. Dr. Mohd Nawawi (USM): Mengesan batu tongkol (boulder) menggunakan kaedah pengimejan geoelektrik 2-D untuk kajian tanah di Sg. Nibong Pulau Pinang
- 6. En Azhari Ahmad (JMG): Sumbangan pemetaan geofizik marin dalam kajian geoteknik
- 7. En Abdul Kahar bin Embi (PPM): Perbandingan kajian geologi subpermukan menggunakan teknik seismik pembiasan dan resistiviti pengimejan di cadangan lebuhraya Kuala Kangsar-Grik (Fasa 2)
- 8. *En Teo Hak Jing (USM):* Survei pembiasan seismik untuk cadangan pembinaan asrama pelajar di Universiti Sains Malaysia

Seminar ini telah berjalan lancar seperti yang dijadualkan dan telah mendapat sambutan yang menggalakkan daripada peserta. Beberapa cadangan berikut telah dikemukakan kepada jawatankuasa penganjur untuk tindakan selanjutnya.

- a) Mengumpul dan menerbitkan semua 'case histories' kajian geofizik yang berkaitan dengan geoteknik di Malaysia.
- b) Mencadangkan pembinaan homepage 'Case Studies in Geophysics' dan senarai 'Local Expertise'.
- c) Bagi seminar-seminar yang berikutnya jawatankuasa dicadangkan untuk menjemput pesertapeserta yang terdiri daripada kalangan jurutera 'Board of Engineer', DEB, para kontraktor dan juga peyertaan dibuka kepada umum.

Abdul Rahim Samsudin



DLIS and archival of interpreted petrophysical data

Peter Boles

Laporan (Report)

Dr. Peter Boles, Senior Research Engineer of Paradigm Geophysical based in Brisbane Australia, gave the above talk to Malaysia Chapters of the SPE & SPWLA and the Petroleum Group of Geological Society of Malaysia on Monday 19th June 2000 at 9th Floor Twin Tower 1, Kuala Lumpur City Centre at 12.00 noon.

Abstrak (Abstract)

DLIS is the API standard for the recording of well log data. Today, the API has defined Version 2.0 of the standard, but 100% of the industry still uses Version 1.0 for the recording of acquisition wireline and LWD data, and for the recording of processed or interpreted petrophysical data. With this, there are issues of weaknesses in the recording of acquisition data to be defined and improved by the various data acquisition companies, and issues of how to best record the interpreted data or results into the physical format of DLIS.

The proposed presentation will outline DLIS and data archival issues that affect the day to day workflow of the well log analyst or petrophysicist using the various commercial software packages available to them.

Firstly, an overview of historical DLIS problems will be presented as they do affect the well log analyst from the data loading point in their workflow. Secondly, some recommendations on good practices will be made to minimize problems in loading DLIS into interpretation software. Thirdly, the issue of auditing of the workflow of the well log analyst with regard to archival of their results into DLIS will be discussed. Today, the industry has no clear guidelines for the third subject. With this in mind, the efforts of POSC to help produce guidelines will be presented along with some details of a pilot project sponsored by a major European oil company and two service companies. Feedback from the Kuala Lumpur talk on this third subject will be transmitted to POSC and other interested groups.

CSM

-

--

Common Rocks of Malaysia

A full colour poster illustrating 28 common rocks of Malaysia. With concise description of the features and characteristics of each rock type including common textures of igneous, sedimentary and metamorphic rocks.

Laminated 94 cm x 66 cm (42" x 26") Size: Student members Price: RM7.00 (one copy per member, subsequent copies RM10.00 each) RM8.00 (one copy per member, subsequent copies RM10.00 each) Members RM10.00 per copy Non-members **COMMON ROCKS** Basalt (Segamat, John Granite (Tampin 13. Conglomerate (Pulau Reda Serpentinite (Raub, P Pegmatite 19. Chert (Nenering, Kedah) 20. Coal (Batu Areng, Selan Mudstone (Kg. Laloh, Kelantan)

Cheques, Money Orders, Postal Orders or Bank Drafts must accompany local orders. Please add 70 sen for postage. For foreign orders, please send your purchase order. We will invoice you in your own currency. Orders should be addressed to:

ORDERS

The Hon. Assistant Secretary GEOLOGICAL SOCIETY OF MALAYSIA c/o Dept. of Geology, University of Malaya 50603 Kuala Lumpur, MALAYSIA

BINRHA-BINRHA PINRSATUAN News of the Society

KEAHLIAN (Membership)

2.

The following applications for membership were approved:

Full Members

 Malliga Palaniapan L & M Instrumentation Sdn. Bhd., 6 Persiaran kerjaya (Jln. Glenmarie), Seksyen U1, 40150 Shah Alam.

Associate Member

- Azman Kassim Fakulti Kejuruteraan Awam, UTM, 81310 UTM, Skudai, Johor.
- Mahat Hj Sibon Jabatan Mineral dan Geosains Malaysia Sabah, Jalan Penampang, P.O. Box 2042, 88999 Kota Kinabalu.

PETUKARAN ALAMAT (Change of Address)

GSM

The following members have informed the Society of their new addresses:

- Mogana Sundram
 16 Headland Street, Sunnybank, 4109
 QLD, Australia.
- Malliga Palaniapan A-15-6, Menara Komanwel A, Vista Komanwel, Bukit Jalil, 55770 Kuala Lumpur.
- Yb. Che Ghani Ambak 3905, Kampong Bukit Chendering, 21080 Kuala Terengganu.
- 4. Mike Friederich BHP Minerals, BRI Building, 6th Floor, Jl. Jend. Sudirman No. 37, Balikpapan 76112, East Kalimantan, Indonesia.

CURRENT ADDRESSES WANTED

The GSM is seeking the address of the following member. Anyone knowing the new address please inform the Society.

 En. Zainal Abidin Jamaluddin Jabatan Geologi, Universiti Kebangsaan Malaysia, 43600 Bangi, Selangor D.E.

PERTAMBAHAN BAHARU PERPUSTAKAAN (New Library Additions)

GSIA

The Society has received the following publications:

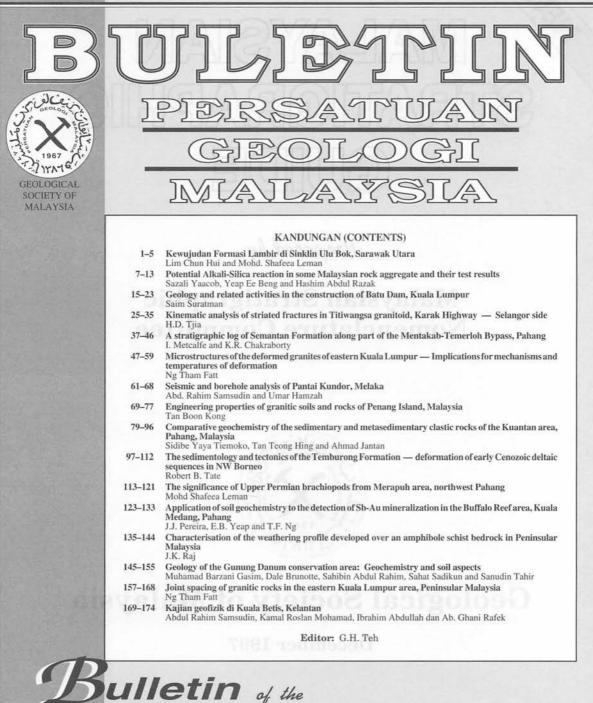
- 1. Geoscience Journal, vol. 4, no. 1, 2000.
- 2. American Museum of Natural History, Bulletin nos. 249 & 251, 2000.
- 3. AAPG Explorer, May, 2000.
- Proceedings of the SOPAC 28th Session, 1999.
- 5. Institute of Geoscience, The University of Tsukuba, no. 25, 1999.
- 6. Bulletin de la Societe belge de la Geologie,

vol. 105, delen 3 & 4, 1996 & vol. 106, 1999.

- 7. Monthly statistics on mining industry in Malaysia, Dec 1999.
- American Museum Novitates, nos. 3290 & 3292, 2000.
- USGS Professional paper: 1999: nos. 1613; 2000: 1619.
- 10. USGS Circular: 2000, no. 1193.

PP 3279/11/93

ISSN 0126-6187



JULY 1994

Cheques, Money Orders, Postal Orders or Bank Drafts must accompany local orders. Please add 80 sen for postage. For foreign orders, please send your purchase order. We will invoice you in your own currency. Orders should be addressed to:

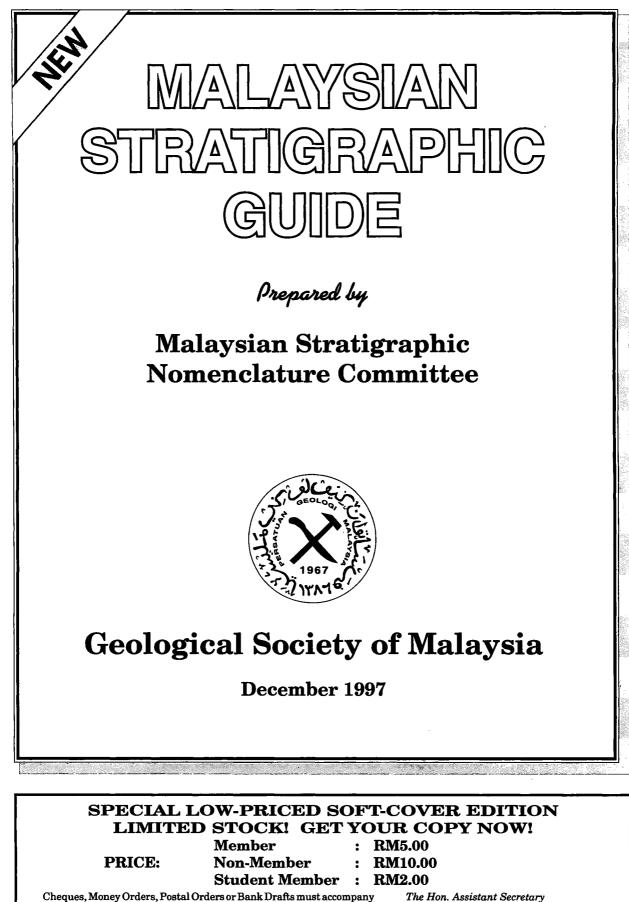
PRICE:

GEOLOGICAL SOCIETY OF MALAYSIA

RM50.00

The Hon. Assistant Secretary GEOLOGICAL SOCIETY OF MALAYSIA c/o Dept. of Geology, University of Malaya 50603 Kuala Lumpur, MALAYSIA

No. 35



Cheques, Money Orders, Postal Orders or Bank Drafts must accompany local orders. Please add 80 sen for postage. For foreign orders, please send your purchase order. We will invoice you in your own currency. Orders should be addressed to: The Hon. Assistant Secretary GEOLOGICAL SOCIETY OF MALAYSIA c/o Dept. of Geology, University of Malaya 50603 Kuala Lumpur, MALAYSIA

GEOLOGICAL SOCIETY OF MALAYSIA PUBLICATIONS Back Issues Available

- Bulletin 1 (Feb 1968). 79 p. Studies in Malaysian Geology. Edited by P.H. Stauffer. A collection of papers presented at a meeting of the Geological Society on 31st January 1967. Price: RM3.00. Out of Stock.
- Bulletin 2 (Dec 1968). 152 p. Bibliography and Index of the Geology of West Malaysia and Singapore by D.J. Gobbett. Price: RM10.00 -Softcover, M\$15.00.
- Bulletin 3 (Mar 1970). 146 p. Papers in Geomorphology and Stratigraphy (with Bibliography supplement). Edited by P.H. Stauffer. Price: RM10.00.
- Bulletin 4 (Jun 1971). 100 p. Papers in Petrology, Structure and Economic Geology. Edited by P.H. Stauffer. Price: RM10.00.
- Bulletin 5 (Feb 1973). 70 p. The Search for Tungsten Deposits by K.F.G. Hosking. Price: RM10.00.
- Bulletin 6 (Jul 1973). 334 p. Proceedings, Regional Conference on the Geology of Southeast Asia. A collection of papers, Kuala Lumpur, March, 1972. Edited by B.K. Tan. Price: RM22.00 – hardcover only.
- Bulletin 7 (Jun 1974). 138 p. A collection of papers on geology. Edited by B.K. Tan. Price: RM12.00.
- Bulletin 8 (Dec 1977). 158 p. A collection of papers on geology. Edited by T.T. Khoo. Price: RM12.00.
- Bulletin 9 (Nov 1977). 277 p. The relations between granitoids and associated ore deposits of the Circum-Pacific region. A collection of papers presented at the IGCP Circum-Pacific Plutonism Project Fifth Meeting. 12-13 November 1975, Kuala Lumpur, Edited by J.A. Roddick & T.T. Khoo. Price: RM25.00. Out of stock.
- Bulletin 10 (Dec 1978). 95 p. A collection of papers on the geology of Southeast Asia. Edited by C.H. Yeap. Price: RM10.00. Out of stock.
- Bulletin 11 (Dec 1979). 393 p. Geology of Tin Deposits. A collection of papers presented at the International Symposium of 'Geology of Tin Deposits', 23-25 March 1978, Kuala Lumpur. Edited by C.H. Yeap. Price: RM50.00.
- Bulletin 12 (Aug 1980). 86 p. A collection of papers on geology. Edited by G.H. Teh. Price: RM20.00.
- Bulletin 13 (Dec 1980). 111 p. A collection of papers on geology of Malaysia and Thailand. Edited by G.H. Teh. Price: RM20.00.
- Bulletin 14 (Dec 1981). 151 p. A collection of papers on geology of Southeast Asia. Edited by G.H. Teh. Price: RM30.00.
- Bulletin 15 (Dec 1982). 151 p. A collection of papers on geology. Edited by G.H. Teh. Price: RM30.00.
- Bulletin 16 (Dec 1983). 239 p. A collection of papers on geology. Edited by G.H. Teh. Price: RM30.00.
- Bulletin 17 (Dec 1984). 371 p. A collection of papers on geology. Edited by G.H. Teh. Price: RM35.00.
- Bulletin 18 (Nov 1985). 209 p. Special Issue on Petroleum Geology. Edited by G.H. Teh & S. Paramananthan. Price: RM30.00.
- Bulletin 19 (Apr 1986) & 20 (Aug 1986). GEOSEA V Proceedings Vols. I & II, Fifth Regional Congress on Geology, Mineral and Energy Resources of Southeast Asia, Kuala Lumpur, 9-13 April 1984. Edited by G.H. Teh & S. Paramananthan. Price for both Bulletins 19 & 20: Members - RM50.00, Non-Members - RM125.00.
- Bulletin 21 (Dec 1987). 271 p. Special Issue on Petroleum Geology Vol. II. Edited by G.H. Teh. Price: RM40.00.
- Bulletin 22 (Dec 1988). 272 p. Special Issue on Petroleum Geology Vol. III. Edited by G.H. Teh. Price: RM40.00.
- Bulletin 23 (Aug 1989). 215 p. A collection of papers on the geology of Malaysia, Thailand and Burma. Edited by G.H. Teh. Price: RM35.00.
- Bulletin 24 (Oct 1989). 199 p. A collection of papers presented at GSM Annual Geological Conference 1987 and 1988. Edited by G.H. Teh. Price: RM35.00.
- Bulletin 25 (Dec 1989). 161 p. Special Issue on Petroleum Geology Vol. IV. Edited by G.H. Teh. Price: RM40.00.
- Bulletin 26 (Apr 1990). 223 p. A collection of papers presented at GSM Annual Geological Conference 1989 and others. Edited by G.H. Teh. Price: RM40.00.
- Bulletin 27 (Nov 1990). 292 p. Special Issue on Petroleum Geology Vol. V. Edited by G.H. Teh. Price: RM40.00.

- Bulletin 28 (Nov 1991). 292 p. Special Issue on Petroleum Geology Vol. VI. Edited by G.H. Teh. Price: RM40.00.
- Bulletin 29 (Jul 1991). 255 p. A collection of papers presented at GSM Annual Geological Conference 1990 and others. Edited by G.H. Teh. Price: RM40.00.
- Bulletin 30 (Apr 1992). 90 p. Annotated bibliography of the geology of the South China Sea and adjacent parts of Borneo by N.S. Haile. Edited by G.H. Teh. Price RM20.00
- Bulletin 31 (Jul 1992). 176 p. A collection of papers presented at GSM Annual Geological Conference 1991 and others. Edited by G.H. Teh. Price: RM35.00.
- Bulletin 32 (Nov 1992). 283 p. Special Issue on Petroleum Geology Vol. VII. Edited by G.H. Teh. Price RM50.00
- Bulletin 33 (Nov 1993). 419 p. Proceedings Symposium on Tectonic Framework and Energy Resources of the Western Margin of the Pacific Basin. Edited by G.H. Teh. Price: RM60.00.
- Bulletin 34 (Dec 1993). 181 p. Bibliography and Index Publications of the Geological Society of Malaysia 1967-1993. Compiled by T.F. Ng. Edited by G.H. Teh. Price: RM30.00.
- Bulletin 35 (Jul 1994). 174 p. A collection of papers presented at GSM Annual Geological Conference 1992 & 1993 and others. Edited by G.H. Teh. Price: RM35.00.
- Field Guide 1 (1973). A 7-day one thousand mile, geological excursion in Central and South Malaya (West Malaysia and Singapore). 40 p. by C.S. Hutchison. Price: RM5.00. Out of stock.
- Abstracts of papers (1972). Regional Conference on the Geology of Southeast Asia, Kuala Lumpur, 1972. 64 p. 8 figs, 3 tables, many extended abstracts. Edited by N.S. Haile. Price: RM6.00.
- Proceedings of the Workshop on Stratigraphic Correlation of Thailand and Malaysia Vol. 1. (1983). Technical Papers. 383 p. Price: RM25.00 (Members: RM12.00).
- WARTA GEOLOGI (Newsletter of the Geological Society of Malaysia). Price: RM5.00 per bimonthly issue from July 1966.
- PACKAGE DEAL 1: Bulletin nos. 2-8, 11 Student Members: RM10.00; Members: RM20.00; Non-Members: RM40.00
- PACKAGE DEAL 2: Bulletin nos. 12-16 Student Members: RM30.00; Members: RM40.00; Non-Members: RM60.00
- PACKAGE DEAL 3: Bulletin nos. 17-18 and 21-23 Student Members: RM60.00; Members: RM80.00; Non-Members: RM100.00
- PACKAGE DEAL 4: Combination of Package Deals 1-3 Student Members: RM100.00; Members: RM140.00; Non-Members: RM200.00
- PACKAGE DEAL 5: Bulletin nos. 19 & 20 + Proceedings of Workshop on Stratigraphic Correlation of Thailand & Malaysia Vol. 1. Student Members: RM30.00; Members: RM50.00; Non-Members: RM125.00

Please note that the Package Deal offers is limited to ONE order per member only. There is no limit on the number of orders for non-members. Prices may be changed without notice.

Individual copies of Bulletin nos. 2-8 and Warta Geologi are available to members at half price. All prices quoted are not inclusive of postage. Please write in for details on postage. Allow 8-10 weeks for delivery.

Cheques, money orders or bank drafts must accompany all orders.

Orders should be addressed to:

The Hon. Assistant Secretary, Geological Society of Malaysia c/o Dept. of Geology, University of Malaya, 50603 Kuala Lumpur, MALAYSIA. TEL: 603-7577036, FAX: 603-7563900

For orders, please write to the Society and you will be invoiced.

ORDER FORM GEOLOGICAL SOCIETY OF MALAYSIA PUBLICATION

Date:

The Assistant Secretary, Geological Society of Malaysia, c/o Department of Geology, University of Malaya, 50603 Kuala Lumpur, MALAYSIA

Dear Sir,

Please send me the following publications. I enclose US\$/RM*.....in cheque/money order/bank draft.*

Item	No. of Copies	Price
		ан - Энин арадаан балаан ал ал ан
· · · · · · · · · · · · · · · · · · ·		
	Sub–Total	
	Signature:	
*Delete where applicable		
Please mail to :		
(Please print)		
		1999 - 11

BINRHA-BINRHA LAIN Other News

KALENDAR (CALENDAR)

2000

July 3-7

GEOLOGICAL SOCIETY OF AUSTRALIA (Biennial Meeting), 15TH AUSTRALIAN GEOLOGICAL CONVENTION (Theme: Understanding Planet Earth — Searching for a sustainable future), University of Technology, Sydney, Australia. (Contact: Misha Frankel, Geological Society of Australia, Suite 706, 301 George Street, Sydney, NSW, Australia. Tel: +61 2 92902194; Fax: +61 2 9290 2198; E-mail: 15thagc@gsa.org.au; Website: www.science.uts.edu.au/agc/agchome.html)

July 3-7

18TH COLLOQUIUM OF AFRICAN GEOLOGY (Hosted and organized by the Austrian Geological Society and the Austrian Mineralogical Society), Graz, Austria. (Contact: Institut für Geologie und Paläontologie, Karl-Franzens-Universität Graz, Heinrichstraße 26, A-8010 Graz, Austria. Tel: +43-316-380-5587; Fax: +43-316-380-9870; E-mail: cag18@bimn22.kfunigraz.ac.at)

July 9-12

INTERNATIONAL CONFERENCE ON CATASTROPHIC EVENTS AND MASS EXTINCTIONS: IMPACTS AND BEYOND, Vienna, Austria. Sponsored by: University of Vienna, Lunar and Planetary Institute, European Science Foundation IMPACT Program, Federal Ministry of Science and Transport, Austria, and the Geological Survey of Austria. (Contact: Elizabeth Wagganer, Impact 2000 Conference, Lunar and Planetary Institute, 3600 Bay Area Boulevard, Houston TX 77058-1113. Tel: (281)486-2177; E-mail: wagganer@lpi.jsc.nasa.gov; Website: http:// cass.jsc.nasa.gov/meetings/impact2000/)

July 11-15

APC-2000, COMBINED AUSTRALIAN PALAEONTOLOGICAL CONVENTION; 3RD INTERNATIONAL SYMPOSIUM ON THE SILURIANSYSTEM; AND 2ND AUSTRALIAN CONODONT SYMPOSIUM, New South Wales, Australia. (Contact: George Wilson, Department of Earth and Planetary Sciences, Macquarie University, Sydney, NSW 2109, Australia. Website: http://www.es.mq.edu.au/ MUCEP/auscos/auscos.htm)

July 12-14

GEOFLUID-III 2000 (The third international conference on fluid evolution, migration and interaction in sedimentary basins and orogenic belts), Barcelona, Spain. (Organized by the University of Barcelona and Instituto Jaume Almera. Website: www.ub.es/geoquimi/geofluids)

July 16-22

APPLIED MINERALOGY — ICAM 2000 (6th International Congress), Gottingen & Hannover, Germany. (Contact: ICAM 2000 Office, P.O. Box 510153, D-30631 Hannover, GERMANY. Tel: +49-511 643 2298; Fax: +49-511 643 3685; E-mail: ICAM2000@bgr.de; Website: www.bgr.de/ICAM2000; abstract deadline: September 1, 1999)

July 16-22

"GEO-INFORMATION FOR ALL" (19th International Congress of the International Society for Photogrammetry and Remote Sensing), Amsterdam, The Netherlands. (Contact: Prof. K.J. Beek, P.O. Box 6, 7500 AA Enschede, The Netherlands. Tel: +31 (0) 53 4874214; Fax: +31 (0) 53 4874200; E-mail: beek@itc.nl)

July 18-23

INTERNATIONAL ASSOCIATION OF VOLCANOLOGY AND CHEMISTRY OF THE EARTH INTERIOR (IAVCEI) GENERAL ASSEMBLY 2000, Bandung, Indonesia. (Contact: Secretariat, Volcanological Survey of Indonesia, Jalan Diponegoro 57, Bandung 40122, Indonesia. Tel: +62-22 772606; Fax: +62-22 702761; E-mail: iavcei@vsi.dpe.go.id; Website: http://www.vsi.dpe.go.id/iavcei.html; abstract deadline: February 29, 2000)

July 31 - August 4

JOINT WORLD CONGRESS ON GROUNDWATER, Forteleza, Brazil. (Contact: ABAS, Ceara Chapter, Avienda Santos Dumont, 7700 Papicu, Fortaleza, CEP 60 150-163, Brazil. Tel: +55 85 265 1288; Fax: +55 85 265 2212)

August 6-17

31ST INTERNATIONAL GEOLOGICAL CONGRESS, Geology and Sustainable Development: Challenges for the Third Millennium, Rio de Janeiro, Brazil. (Contact: 31st IGC Secretariat Bureau, Av. Pasteur, 404-ANEXO 31 IGC, Urca, Rio de Janeiro RJ, CEP 22.290-240 Brazil. Tel: +55 21 295 5847; Fax: 8094; E-mail: +5521 295 3ligc@cristal.cprm.gov.br; Website: www.3ligc.org. To request current Circular, send e-mail to mailto:address@3ligc.org)

September 3-8

GOLDSCHMIDT 2000 (International Conference), Oxford, UK. (Contact: P. Beattie, Cambridge Publications, Publications House, P.O. Box 27, Cambridge UK CB1 4GL. Tel: +44-1223 333438; Fax: +44-1223 333438; Email: Gold2000@campublic.co.uk; Website: http://www.campublic.co.uk/science/conference/ Gold2000/)

September 11-15

8TH INTERNATIONAL NANNOPLANKTON ASSOCIATION CONFERENCE, Bremen, Germany. (Contact: Prof. Helmut Willems, FB-5-Geowissenschaften, Universität Bremen, Postfach 330 440, 28334 Bremen, Germany. Tel: +494212182198; Fax: +494212184451; E-mail: willems@micropal.uni-bremen.de; Website: http://uni.bremen.de/-micropal/ ina8.html)

September 17-21

7TH INTERNATIONAL CONFERENCE ON PALEOCEANOGRAPHY, Sapporo, Japan. (Contact: Prof. Helmut Weissert, Geological Institute, ETH-Zurich, CH-8092 Zurich Switzerland. Tel: +41(0)16323715; Fax: +41 (0)16321030; E-mail: helmi@erdw.ethz.ch; Website: http://www.ijnet.or.jp/jtb-cs/icp7/)

September 17-26

KARST'2000: 6TH INTERNATIONAL SYMPOSIUM AND FIELD SEMINAR ON PRESENT STATE AND FUTURE TRENDS OF KARST STUDIES, Marmaris, Turquie. (Contact: Hacettepe University, International Research and Application Centre for Karst Water Resources (UKAM), Beytepe Campus, 06532 Ankara, Turquie. Fax: 90 312 299 213; E-mail: ukam@naim.jeo.edu.tr)

September 25-29

12TH INTERNATIONAL SYMPOSIUM ON PLACER AND WEATHERED ROCK DEPOSITS, Moscow, Russia. Pre-congress and post-congress workshops and field excursions. Abstract deadline: May 1, 2000. (Contact: Prof. Patyk-Kara N.G., Secretary General, IGEM RAS, 35. Staromonetny Per., 109017 Moscow. Tel: 7 (095) 230-8427; Fax: 7 (095) 230-2179; Email; rkv2000@igem.ru; Website: http:// www.igem.ru/symp/rkv2000/)

October

INTERNATIONAL MILLENNIUM CONGRESS ON GEOENGINEERING, Melbourne, Australia. (More information soon)

October 11-13

RISK ANALYSIS 2000, Second International Conference on Computer Simulation in Risk Analysis and Hazard Mitigation, Bologna, Italy. Organised by Wessex Institute of Technology (WTT), Ashurst Lodge, Ashurst, Southampton SO40 7AA, UK. (Contact: Karen Savage, RISK 2000/1479. Tel: +44(0)238 029 3223; Fax: +44(0)238 029 2853; E-mail: ksavage@wessex.ac.uk; Website: www.wessex.ac.uk/conferences/2000)

October 15-18 (Provisional)

AMERICANASSOCIATION OF PETROLEUM GEOLOGISTS (International Meeting), Bali, Indonesia. (Contact: AAPG Conventions Dept., P.O. Box 979, Tulsa, OK 74101-0979, USA. Tel: 1 918 560 2679; Fax: 1 918 560 2684)

October 23-27

9TH INTERNATIONAL CORAL REEF SYMPOSIUM, Bali, Indonesia. (Contact: Secretariat of the International Coral Reef Symposium, c/o COREMAP, Jl. Raden Saleh 43, Jakarta 10330, Indonesia. Tel: +62 21 314 30 80; Fax: +62 21 327 958; E-mail: coremap@indosat.net.id; Website: http:// www.coremap.or.id)

October 23-27

INTERNATIONAL ASSOCIATION OF HYDROGEOLOGISTS (30th Annual Meeting), Cape Town, South Africa.

November 13-16

GEOLOGICAL SOCIETY OF AMERICA (Annual Meeting), Reno, Nevada, USA. (Contact: GSA Meetings Dept., P.O. Box 9140, Boulder, CO 80301-9140, USA. Tel: +1303 447 2020; Fax: +1 303 447 1133; E-mail: meetings@geosociety.org; WWW: http:// www.geosociety.org/meetings/index.htm)

November 19-24

GEOTECHNICAL AND GEOLOGICAL ENGINEERING — GEOENG 2000 (International Conference), Melbourne, Australia. (Contact: GeoEng2000, ICMS Pty. Ltd., 84 Queensbridge Street, Southbank, Vic 3006, Australia. Tel: +61396820244; Fax: +61 396820288); E-mail: geoeng2000@icms.com.au; Website: http://civil-www.eng.monash.edu.au/ discipl/mgg/geo2000.htm)

December 3-6

DEEP WATER RESERVOIRS OF THE WORLD (Gulf Coast Section of Society of Economic Paleontologists and Mineralogists Foundation Research Conference), Houston, Texas. (Contact: GCSSEPM Foundation, 165 Pineburst Rd., West Hartland, Conn. 06091-0065. Tel: 800/436-1424; Fax: 860/738-3542; E-mail: gcssepm@mail.snet.net; Website: http:/ /www.gcssepm.org)

December 11-16

INTERNATIONAL SYMPOSIUM AND FIELD WORKSHOP ON GEODYNAMIC EVOLUTION OF HIMALAYA-KARAKORAM-EASTERN SYNTAXIS (INDO-BURMA RANGE)-ANDAMAN NICOBAR ISLANDARC AND ADJOINING REGION, Lucknow, India. (Contact: Prof. A.K. Sinha, Director/Dr. Anil Chandra, Organizing Secretary, Birbal Sahni Institute of Palaeobotany, 53 University Road, Lucknow 226 001, India. Tel: 0091-0522-333620/32491/323206/325822/325945; Fax: 0091-0522-381948/374528; E-mail: bsip@bsip.sirnetd.ernet.in)

December 15-19

AMERICAN GEOPHYSICAL UNION (FALL MEETING), San Francisco, California, USA. (Contact: AGU Meetings Department, 2000 Florida Avenue, NW, Washington, DC 20009 USA. Tel: +1 202 462 6990; Fax: +1 202 328 0566; E-mail: meetinginfo@kosmos.agu.org; Website: http://www/agu.org)

2001

May 11-21

MID-PALAEOZOIC BIO-AND GEODYNAMICS: THE NORTH GONDWANA-LAURUSSIA INTERACTION, Joint meeting of the 'International Geological Correlation Program (IGCP) 421' and the 'Subcommission on Devonian Stratigraphy (SDS)' hosted by the 'Senckenbergische Naturforschende Gesellschaft', Frankfurt am Main at the 'Forschungsinstitut und Naturmuseum Senkenberg' Frankfurt am Main, Germany. (Contact: G. Plodowski, Forschungsinstitut Senckenberg, Senckenberganlage 25. D-60325 Frankfurt am Main. Tel: ++49-69-97075127; Fax: ++49-69-97075137: E-mail: gplodows@sngkw.uni-frankfurt.de)

June 3-6

AMERICANASSOCIATION OF PETROLEUM GEOLOGISTS (Annual Meeting), Denver, Colorado, USA. (Contact: AAPG Conventions Department, P.O. Box 979, 1444 S. Boulder Ave., Tulsa, OK 74101-0979, USA. Tel: +1 918 560 2679; Fax: +1 918 560 2684; E-mail: dkeim@aapg.org)

June 11-16

63RD EAGE CONFERENCE & TECHNICAL EXHIBITION, Amsterdam, The Netherlands. (Contact: EAGE Conference Dept., P.O. Box 59, 3990 DB Houten, The Netherlands. Tel: +31 30 6354055; Fax: +31 30 6343524)

108

July 30 - August

INTERNATIONAL ASSOCIATION OF ENGINEERING GEOLOGY AND THE ENVIRONMENT (IAEG), "Engineering Geological Problems of Urban Areas" (International Symposium), Ekaterinburg, Russia. (Contact: Secretariat, "EngGeolCity-2001, UralTISIZ 79, Bazhov str., Ekaterinburg, Russia 620075. Tel: +7 3432 559772; Fax: +7 3432 550043; E-mail: UralTIS@etel.ru)

August 23-28

INTERNATIONAL CONFERENCE ON GEOMORPHOLOGY (5th), Tokyo, Japan. (Contact: Prof. K. Kashiwaya, Dept. of Earth Sciences, Kanazawa University, Kanazawa, 920-1192 Japan. E-mail: kashi@kenroku.kanazawa-u.ac.jp)

September 6-12

IAMG2001 (THE ANNUAL CONFERENCE OF THE INTERNATIONAL ASSOCIATION FOR MATHEMATICAL GEOLOGY), Cancún, Mexico. (Contact: IAMG2001 Conference Secretariat, c/o Jorgina A. Ross, Kansas Geological Survey, 1930 Constant Avenue, Lawrence, KS 66047-3724, USA. Tel: +785-864-3965; Fax: +785-864-5317; E-mail: aspiazu@kgs.ukansedu; Website: http:// www.kgs.ukans.edu/Conferences/IAMG/ index.html)

November 5-8

GEOLOGICAL SOCIETY OF AMERICA (Annual Meeting), Boston, Massachusetts, USA. (Contact: GSA Meetings Dept., P.O. Box 9140, Boulder, CO 80301-9140, USA; Tel: +1 303 447 2020; Fax: +1 303 447 1133; E-mail: meetings@geosociety.org; WWW: http:// www.geosociety.org/meetings/index.htm)

2002

INTERNATIONAL ASSOCIATION ON THE GENESIS OF ORE DEPOSITS (11th International Symposium), South Africa. (Contact: Dr. Erik Hammerbeck, Geological Survey, Department of Mineral and Energy Affairs, 280 Pretoria Street, Private Bag X112, Silverton, Pretoria 0001, South Africa. Tel: +012 841 1130; Fax: +012 841 1203; E-mail: ehammerb@geoscience.org.za)

April 7-10

AMERICANASSOCIATION OF PETROLEUM GEOLOGISTS (Annual Meeting), Houston, Texas, USA. (Contact: AAPG Conventions Department, P.O. Box 979, 1444 S. Boulder Ave., Tulsa, OK 74101-0979, USA. Tel: +1 918 560 2679; Fax: +1 918 560 2684; E-mail: dkeim@aapg.org)

July 7-12

16TH INTERNATIONAL SEDIMENTOLOGICAL CONGRESS, Auckland Park, Gauteng, South Africa. (Contact: Bruce Cairncross, Department of Geology, Rand Africans University, P.O. Box 524, Auckland Park, 2006, South Africa. Tel: +27114892313; Fax: +27114892309; E-mail: bc@na.rau.ac.za; Website: http:// general.rau.ac.za/geology/announcement.htm)

September 16-20

INTERNATIONAL ASSOCIATION OF ENGINEERING GEOLOGY AND THE ENVIRONMENT (IAEG), "Engineering Geology for Developing Countries" (9th International Congress), Durban, South Africa. (Contact: The Technical Committee, 9th IAEG Congress, P.O. Box 1283, Westville 3630, South Africa)

October 28-31

GEOLOGICAL SOCIETY OF AMERICA (Annual Meeting), Denver, Colorado, USA. (Contact: GSA Meetings Dept., P.O. Box 9140, Boulder, CO 80301-9140, USA; Tel: +1303 447 2020; Fax: +1 303 447 1133; E-mail: meetings@geosociety.org; WWW: http:// www.geosociety.org/meetings/index.htm)

GEOLOGICAL SOCIETY OF MALAYSIA PUBLICATIONS

General Information

Papers should be as concise as possible. However, there is no fixed limit as to the length and number of illustrations. Normally, the whole paper should not exceed 30 printed pages. The page size will be 204 x 280 mm (8 x 11 inches).

The final decision regarding the size of the illustrations, sections of the text to be in small type and other matters relating to printing rests with the Editor.

The final decision of any paper submitted for publication rests with the Editor who is aided by a Special Editorial Advisory Board. The Editor may send any paper submitted for review by one or more reviewers. Authors can also include other reviewers' comments of their papers. Scripts of papers found to be unsuitable for publication may not be returned to the authors but reasons for the rejection will be given. The authors of papers found to be unsuitable for publication may appeal only to be Editor for reconsideration if they do not agree with the reasons for rejection. The Editor will consider the appeal together with the Special Editorial Advisory Board.

Unless with the consent of the Editor, papers which have been published before should not be submitted for consideration.

Authors must agree not to publish elsewhere a paper submitted and accepted.

Authors alone are responsible for the facts and opinions given in their papers and for the correctness of references etc.

One set of proofs will be sent to the author (if time permits), to be checked for printer's errors. In the case of two or more authors, please indicate to whom the proofs should be sent.

Twenty-five reprints of each article published are supplied free-of-charge. Additional reprints can be ordered on a reprint order form, which is included with the proofs.

Correspondence: All papers should be submitted to

The Editor (Dr. Teh Guan Hoe) Geological Society of Malaysia c/o Geology Department University of Malaya 50603 Kuala Lumpur MALAYSIA

Tel: (603) 7957 7036 Fax: (603) 7956 3900

Script Requirements

Scripts must be written in Bahasa Malaysia (Malay) or English.

Two copies of the text and illustrations must be submitted. The scripts must be typewritten double-spaced on paper not exceeding 210 x 297 mm (or 8.27×11.69 inches, A4 size). One side of the page must only be typed on.

Figure captions must be typed on a separate sheet of paper. The captions must not be drafted on the figures. The figure number should be marked in pencil on the margin or reverse side.

Original maps and illustrations or as glossy prints should ideally be submitted with sufficiently bold and large lettering to permit reduction to 18×25 cm: fold-outs and large maps will be considered only under special circumstances.

Photographs should be of good quality, sharp and with contrast. For each photograph, submit two glossy prints, at least 8 x 12.5 cm and preferably larger. Use of metric system of measurements (SI) is strongly urged wherever possible.

An abstract in English which is concise and informative is required for each paper.

References cited in the text should be listed at the end of the paper and arranged in alphabetical order and typed double-spaced. The name of the book or journal must be in *italics*. The references should be quoted in the following manner:

HAMILTON, W., 1979. Tectonics of the Indonesian region. U.S. Geological Survey Professional Paper 1078, 345p.

- HOSKING, K.F.G., 1973. Primary mineral deposits. In Gobbett, D.J. and Hutchison, C.S. (Eds.), Geology of the Malay Peninsula (West Malaysia and Singapore). Wiley-Interscience. New York, 335-390.
- HUTCHISON, C.S., 1989. *Geological Evolution of South-east* Asia. Clarendon Press, Oxford. 368p.

SUNTHARALINGAM, T., 1968. Upper Paleozoic stratigraphy of the area west of Kampar, Perak. *Geol. Soc. Malaysia Bull.* 1, 1-15.

TAYLOR, B., AND HAYES, D.E., 1980. The tectonic evolution of the South China Sea basin. In: D.E. Hayes (Ed.), The Tectonic and Geologic Evolution of Southeast Asian Sea and Islands, Part 2. Am. Geophy. Union Monograph 23, 89-104.

Submission of electronic text. In order to publish the paper as quickly as possible after acceptance, authors are requested to submit the final text also on a 3.5" diskette. Both Macintosh and PC (DOS/Windows) platforms are supported. Main text, tables and illustrations should be stored in separate files with clearly identifiable names. Text made with most word processors can be readily processed but authors are advised to provide an additional copy of the text file in ASCII format. Preferred format for illustration is Encapsulated PostScript (EPS) but authors may submit graphic files in their native form. It is essential that the name and version of softwares used is clearly indicated. The final manuscript may contain parts (e.g. formulae, complex tables) or last-minute corrections which are not included in the electronic text on the diskette; however, this should be clearly marked in an additional hardcopy of the manuscript. Authors are encouraged to ensure that apart from any such small last-minute corrections, the disk version and the hardcopy must be identical. Discrepancies can lead to proofs of the wrong version being made.

